



## **Regulatory Program**

## APPROVED JURISDICTIONAL DETERMINATION FORM U.S. Army Corps of Engineers

This form should be completed by following the instructions provided in the Approved Jurisdictional Determination Form User Manual.

## **SECTION I: BACKGROUND INFORMATION**

A. COMPLETION DATE FOR APPROVED JURISDICTIONAL DETERMINATION (JD): January 17, 2019

B. ORM NUMBER IN APPROPRIATE FORMAT (e.g., HQ-2015-00001-SMJ): MVP-2018-01312-DAS

C. PROJECT LOCATION AND BACKGROUND INFORMATION:	
State: Minnesota County/parish/borough: Martin County City: Fairmont	
Center coordinates of site (lat/long in degree decimal format): Lat. 43.65295, Long94.44291.	
Map(s)/diagram(s) of review area (including map identifying single point of entry (SPOE) watershed and/or potential	al
jurisdictional areas where applicable) is/are: $\square$ attached $\square$ in report/map titled .	
Other sites (e.g., offsite mitigation sites, disposal sites, etc.) are associated with this action and are recorded o	n a
different JD form. List JD form ID numbers (e.g., HQ-2015-00001-SMJ-1):	
D. REVIEW PERFORMED FOR SITE EVALUATION:	
✓ Office (Desk) Determination Only. Date: 9-Jan-2019.	
Office (Desk) and Field Determination. Office/Desk Date(s): Field Date(s):	
SECTION II: DATA SOURCES	
Check all that were used to aid in the determination and attach data/maps to this JD form and/or references/citation	വട
in the administrative record, as appropriate.	
Maps, plans, plots or plat submitted by or on behalf of the applicant/consultant. Title/Date: Hawkins Chevy	
Wetland Delineation 15-May-2018.	
Data sheets prepared/submitted by or on behalf of the applicant/consultant.	
Office concurs with data sheets/delineation report Title/Date: Hawkins Chevy Wetland Delineation 10-May	-
2018.	
Office does not concur with data sheets/delineation report. Summarize rationale and include information	
on revised data sheets/delineation report that this JD form has relied upon:  Revised Title/Date:	
Data sheets prepared by the Corps. Title/Date:	
Corps navigable waters study. Title/Date:	
CorpsMap ORM map layers. Title/Date:	
USGS Hydrologic Atlas. Title/Date:	
USGS, NHD, or WBD data/maps. Title/Date: .	
USGS 8, 10 and/or 12 digit HUC maps. HUC number: .	
USGS maps. Scale & quad name and date: USGS 1:24K Quad Name Fairmont.	
USDA NRCS Soil Survey. Citation: Martin County.	
USFWS National Wetlands Inventory maps. Citation: USFWS NWI Wetland Mapper	
State/Local wetland inventory maps. Citation:	
FEMA/FIRM maps. Citation:	
Photographs: Aerial. Citation: USDA 13-Jul-1938, 19-Aug-1954, and 21-Aug-1962. Google Earth 1991 and	
2016 or Other. Citation:	
Previous determinations. File no. and date of jurisdictional determination letter: .	
Applicable/supporting case law: .	
Applicable/supporting scientific literature: .	
Other information (please specify):	

## **SECTION III: SUMMARY OF FINDINGS**

Complete Spreadsheet Tab "Aquatic Resources" - Required for All AJDs

	RIVERS AND HARBORS ACT (RHA) SECTION 10 DETERMINATION OF JURISDICTION: "navigable waters of the U.S." within RHA jurisdiction (as defined by 33 CFR part 329) in the review area.		
_	• List water(s) and area/length within review area – Required:		
NO	TE: If the navigable water is not subject to the ebb and flow of the tide or included on the District's list of Section		
	navigable waters list, DO NOT USE THIS FORM TO MAKE THE DETERMINATION. The District must continue to		
	ow the procedure outlined in 33 CFR part 329.14 to make a Section 10 RHA navigability determination.		
В.	CLEAN WATER ACT (CWA) SECTION 404 DETERMINATION OF JURISDICTION: "waters of the U.S." within		
CW	A jurisdiction (as defined by 33 CFR part 328.3) in the review area. Check all that apply.		
	(a)(1): All waters which are currently used, were used in the past, or may be susceptible to use in interstate or		
	foreign commerce, including all waters which are subject to the ebb and flow of the tide. (Traditional Navigable Waters or TNW).		
	Complete Spreadsheet Tab "(a)(1)" - Required		
	☐ This JD includes a case-specific (a)(1) TNW (Section 404 navigable-in-fact) determination on a water that has		
	not previously been designated as such. Documentation required for this case-specific (a)(1) TNW determination		
_	is attached.		
	(a)(2): All interstate waters, including interstate wetlands.		
_	<ul><li>Complete Spreadsheet Tab "(a)(2)" - Required</li></ul>		
	(a)(3): The territorial seas.		
_	<ul><li>Complete Spreadsheet Tab "(a)(3)" - Required</li></ul>		
	(a)(4): All impoundments of waters otherwise identified as waters of the U.S. under 33 CFR part 328.3.		
_	<ul><li>Complete Spreadsheet Tab "(a)(4)" - Required</li></ul>		
	(a)(5): All tributaries, as defined in 33 CFR part 328.3, of waters identified in paragraphs (a)(1)-(a)(3) of 33 CFR		
	part 328.3.		
_	<ul><li>Complete Spreadsheet Tab "(a)(5)" - Required</li></ul>		
	(a)(6): All waters adjacent to a water identified in paragraphs (a)(1)-(a)(5) of 33 CFR part 328.3, including		
	wetlands, ponds, lakes, oxbows, impoundments, and similar waters.		
	Complete Spreadsheet Tab "(a)(6)" - Required		
	Bordering/Contiguous.		
	Neighboring:		
	(c)(2)(i): All waters located within 100 feet of the ordinary high water mark (OHWM) of a water identified in		
	paragraphs (a)(1)-(a)(5) of 33 CFR part 328.3.		
	(c)(2)(ii): All waters located within the 100-year floodplain of a water identified in paragraphs (a)(1)-(a)(5) of		
	33 CFR part 328.3 and not more than 1,500 feet of the OHWM of such water.		
	(c)(2)(iii): All waters located within 1,500 feet of the high tide line of a water identified in paragraphs (a)(1) or		
	(a)(3) of 33 CFR part 328.3, and all waters within 1,500 feet of the OHWM of the Great Lakes. (a)(7): All waters identified in 33 CFR 328.3(a)(7)(i)-(v) where they are determined, on a case-specific basis, to		
ш	have a significant nexus to a water identified in paragraphs (a)(1)-(a)(3) of 33 CFR part 328.3.		
	• Complete Spreadsheet Tab "(a)(7)" for the significant nexus determination. Attach a map		
	delineating the SPOE watershed boundary with (a)(7) waters identified in the similarly situated		
	analysis. – Required		
	Includes water(s) that are geographically and physically adjacent per (a)(6), but are being used for established,		
	normal farming, silviculture, and ranching activities (33 USC Section 1344(f)(1)) and therefore are not adjacent		
	and require a case-specific significant nexus analysis.		
	(a)(8): All waters located within the 100-year floodplain of a water identified in paragraphs (a)(1)-(a)(3) of 33		
_	CFR part 328.3 not covered by (c)(2)(ii) above and all waters located within 4,000 feet of the high tide line or		
	OHWM of a water identified in paragraphs (a)(1)-(a)(5) of 33 CFR part 328.3 where they are determined on a		
	case-specific basis to have a significant nexus to a water identified in paragraphs (a)(1)-(a)(3) of 33 CFR part		
	328.3.		
	<ul> <li>Complete Spreadsheet Tab "(a)(8)" for the significant nexus determination. Attach a map</li> </ul>		
	delineating the SPOE watershed boundary with (a)(8) waters identified in the similarly situated		
	analysis. – Required		
	Includes water(s) that are geographically and physically adjacent per (a)(6), but are being used for established,		
	normal farming, silviculture, and ranching activities (33 USC Section 1344(f)(1)) and therefore are not adjacent		
	and require a case-specific significant nexus analysis.		
C. NON-WATERS OF THE U.S. FINDINGS:			
	eck all that apply.		
	The review area is comprised entirely of dry land.		

Potential-(a)(7) Waters: Waters that DO NOT have a significant nexus to a water identified in paragraphs (a)(1)-(a)(3) of 33 CFR part 328.3.
<ul> <li>Complete Spreadsheet Tab "NonWaters-No SigNex". Attach a map delineating the SPOE watershed boundary with potential (a)(7) waters identified in the similarly situated analysis. – Required</li> </ul>
Includes water(s) that are geographically and physically adjacent per (a)(6), but are being used for established normal farming, silviculture, and ranching activities (33 USC Section 1344(f)(1)) and therefore are not adjacent
and require a case-specific significant nexus analysis.  Potential-(a)(8) Waters: Waters that DO NOT have a significant nexus to a water identified in paragraphs (a)(1)-(a)(3) of 33 CFR part 328.3.
<ul> <li>Complete Spreadsheet Tab "NonWaters-No SigNex". Attach a map delineating the SPOE watershed boundary with potential (a)(8) waters identified in the similarly situated analysis. – Required</li> </ul>
Includes water(s) that are geographically and physically adjacent per (a)(6), but are being used for established normal farming, silviculture, and ranching activities (33 USC Section 1344(f)(1)) and therefore are not adjacent and require a case-specific significant nexus analysis.
<ul> <li>Excluded Waters (Non-Waters of U.S.), even where they otherwise meet the terms of paragraphs (a)(4)-(a)(8):</li> <li>Complete Spreadsheet Tab "NonWaters-Excluded" - Required</li> </ul>
(b)(1): Waste treatment systems, including treatment ponds or lagoons designed to meet the requirements of the CWA.
<ul> <li>(b)(2): Prior converted cropland.</li> <li>(b)(3)(i): Ditches with ephemeral flow that are not a relocated tributary or excavated in a tributary.</li> <li>(b)(3)(ii): Ditches with intermittent flow that are not a relocated tributary, excavated in a tributary, or drain wetlands.</li> </ul>
(b)(3)(iii): Ditches that do not flow, either directly or through another water, into a water identified in paragraphs (a)(1)-(a)(3).
<ul> <li>(b)(4)(i): Artificially irrigated areas that would revert to dry land should application of water to that area cease.</li> <li>(b)(4)(ii): Artificial, constructed lakes and ponds created in dry land such as farm and stock watering ponds, irrigation ponds, settling basins, fields flooded for rice growing, log cleaning ponds, or cooling ponds.</li> <li>(b)(4)(iii): Artificial reflecting pools or swimming pools created in dry land.¹</li> <li>(b)(4)(iv): Small ornamental waters created in dry land.¹</li> </ul>
(b)(4)(v): Water-filled depressions created in dry land incidental to mining or construction activity, including pits excavated for obtaining fill, sand, or gravel that fill with water.
(b)(4)(vi): Erosional features, including gullies, rills, and other ephemeral features that do not meet the definition of tributary, non-wetland swales, and lawfully constructed grassed waterways. <sup>1</sup>
<ul> <li>(b)(4)(vii): Puddles.¹</li> <li>(b)(5): Groundwater, including groundwater drained through subsurface drainage systems.¹</li> <li>(b)(6): Stormwater control features constructed to convey, treat, or store stormwater that are created in dry land.¹</li> </ul>
<ul> <li>(b)(7): Wastewater recycling structures created in dry land; detention and retention basins built for wastewater recycling; groundwater recharge basins; percolation ponds built for wastewater recycling; and water distributary structures built for wastewater recycling.</li> </ul>
Other non-jurisdictional waters/features within review area that do not meet the definitions in 33 CFR 328.3 of (a)(1)-(a)(8) waters and are not excluded waters identified in (b)(1)-(b)(7).

• Complete Spreadsheet Tab "NonWaters-Other" - Required

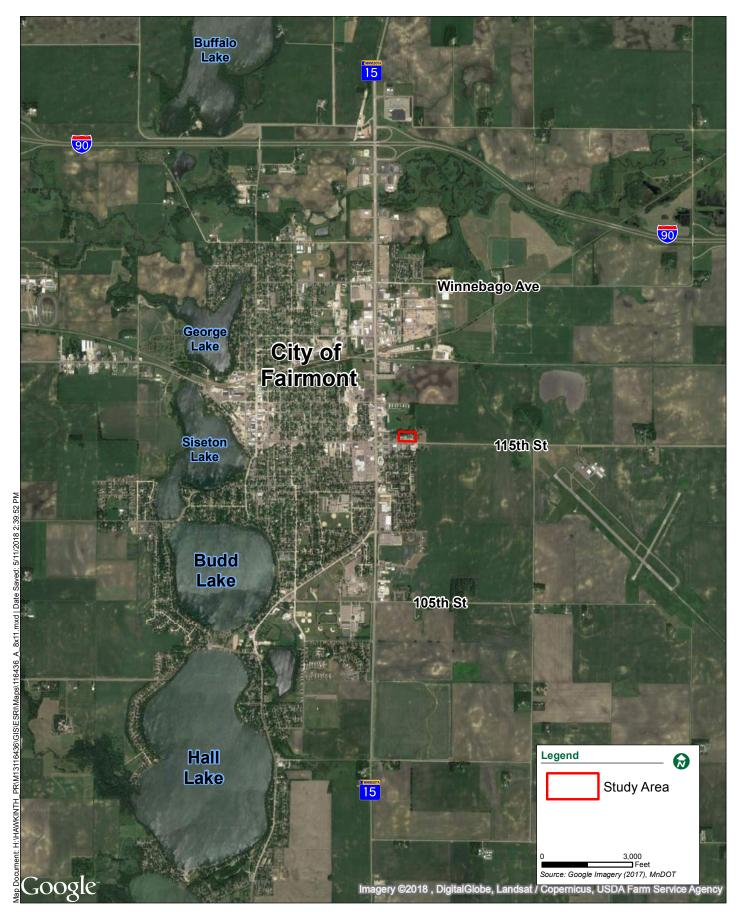
D. ADDITIONAL COMMENTS TO SUPPORT JD: This jurisdictional determination is applicable to the area within the boundaries of W2 (0.13 acre), as shown on the enclosed drawings labeled MVP-2018-01312-DAS (AJD Drawings) Drawing 1-5 of 5. W1 is not being considered as part of this determination. W2 consists of an irregularly shaped depression that was constructed in upland as a result of construction activity. In a 1938 aerial photo, the site of W2 does not include wetland signatures or visible structures, however, a road is apparent within the site. In aerial photos taken in 1954 and 1962, a building is observed in the site of W2. The building is no longer observed in aerial photos taken in 1991 or 2016. The National Wetland Inventory does not identify wetland and the Martin County Soil Survey does not identify hydric soils at the site of W2. The area to the south of W2 is currently used as a car dealership, the area to the north appears to be undeveloped land, and the area to the east is in agricultural use. Considering no wetland is apparent prior to construction activity on the site associated with the removal of the building, which is supported by aerial photo documentation, soil survey data, and National Wetland Inventory data, it is determined that W2 is not a water of the U.S., because it was created in dry land as a result of construction activity.

<sup>&</sup>lt;sup>1</sup> In many cases these excluded features will not be specifically identified on the approved JD form, unless specifically requested. Corps Districts may, in case-by-case instances, choose to identify some or all of these features within the review area.

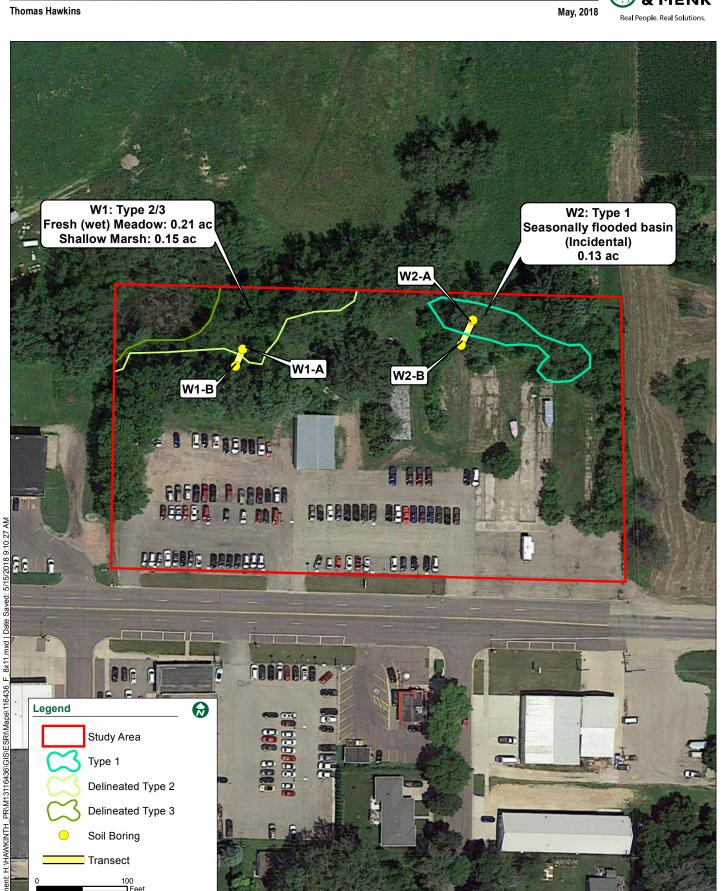
Thomas Hawkins

May, 2018





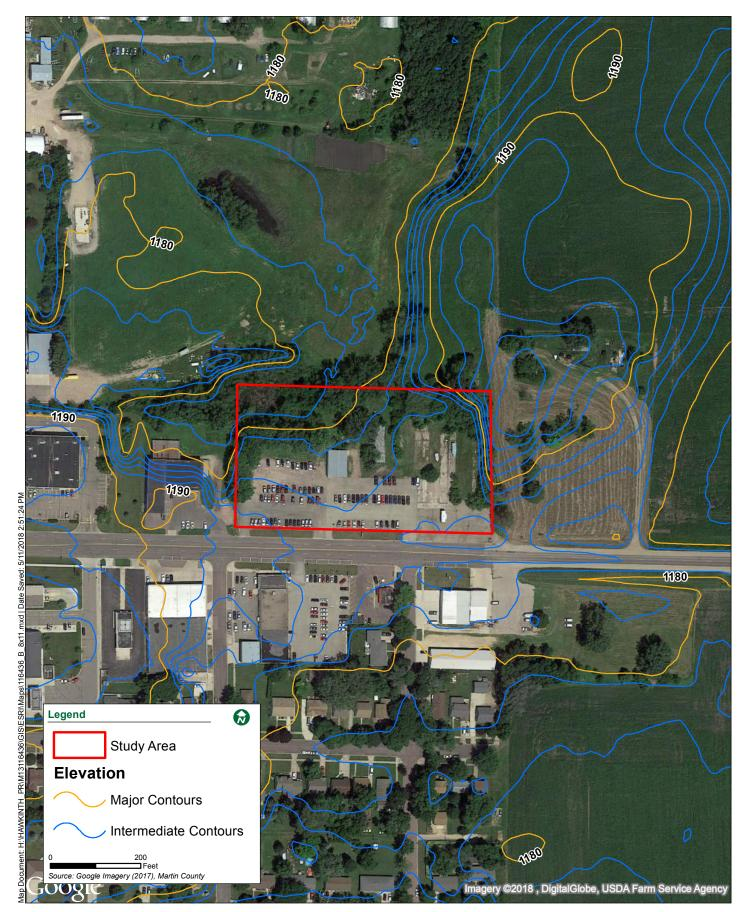
W & MENK



May, 2018

BOLTON & MENK Real People. Real Solutions.

Thomas Hawkins



Thomas Hawkins



BOLTON & MENK

Thomas Hawkins

May, 2018

