

### DEPARTMENT OF THE ARMY ST. PAUL DISTRICT, CORPS OF ENGINEERS 180 FIFTH STREET EAST, SUITE 700 ST. PAUL, MN 55101-1678

September 24, 2020

Regulatory File No. MVP-2005-05106-ASG

Eric Parker Heartland Ecological Group, Inc. 4821 Elm Island Circle Waterford, WI 53185

Dear Mr. Parker:

This letter regards an approved jurisdictional determination for the Fairway Village Cedarburg Highway 60 project in the City of Cedarburg. The project site is in Section 22, Township 10 North, Range 21 East, Ozaukee County, Wisconsin. The review area for our jurisdictional determination includes wetland W-09 and is identified on the enclosed figures, labeled 2005-05106-ASG Figures 1 through 2 of 2.

The review area contains no waters of the United States subject to Corps of Engineers (Corps) jurisdiction. Therefore, you are not required to obtain Department of the Army authorization to discharge dredged or fill material within this area. The rationale for this determination is provided in the enclosed Approved Jurisdictional Determination form. This determination is only valid for the review area described. You are also cautioned that the area of waters described on the enclosed Jurisdictional Determination form is approximate and is not based on a precise delineation of aquatic resources.

If you object to this approved jurisdictional determination, you may request an administrative appeal under Corps regulations at 33 CFR 331. Enclosed you will find a Notification of Appeal Process (NAP) fact sheet and Request for Appeal (RFA) form. If you request to appeal this determination, you must submit a completed RFA form to the Mississippi Valley Division Office at the address shown on the form.

In order for an RFA to be accepted by the Corps, the Corps must determine that it is complete, that it meets the criteria for appeal under 33 CFR 331.5, and that it has been received by the Division Office within 60 days of the date of the enclosed NAP. It is not necessary to submit an RFA form to the division office if you do not object to the determination in this letter.

This approved jurisdictional determination may be relied upon for five years from the date of this letter. However, the Corps reserves the right to review and revise the determination in response to changing site conditions, information that was not considered during our initial review, or off-site activities that could indirectly alter the extent of wetlands and other resources on-site. This determination may be renewed at the end of the five year period provided you submit a written request and our staff are able to verify that the limits established during the original determination are still accurate.

Regulatory Branch (File No. MVP-2005-05106-ASG)

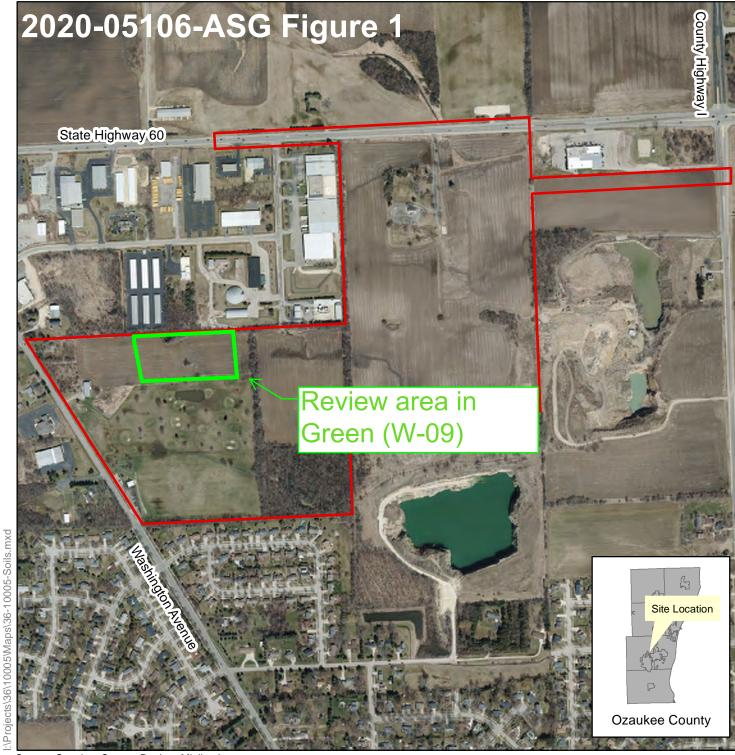
If you have any questions, please contact Anthony Kitchen in our Brookfield office at (651) 290-5729 or Anthony.J.Kitchen@usace.army.mil. In any correspondence or inquiries, please refer to the Regulatory file number shown above.

Sincerely,

for Todd M. Vesperman Chief, WI East Branch

Enclosures

cc: Ryan Pappas, Wisconsin Department of Natural Resources



Source: Ozaukee County, Ruekert-Mielke, Inc

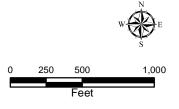
Date: September, 2019



Study Area

Figure 1 Site Location

Wetland Delineation Cedarburg HWY 60 City of Cedarburg, Wisconsin







### Legend

Upland Data Point

R/M Delineation

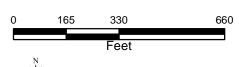
Study Area

Wetland Data Point

WWI Wetland

Figure 5b
R/M Delineation
West Portion of Study Area
Revised November 2019

Cedarburg HWY 60 Wetland Delineation Cedarburg, Wisconsin









## U.S. ARMY CORPS OF ENGINEERS REGULATORY PROGRAM APPROVED JURISDICTIONAL DETERMINATION FORM (INTERIM) NAVIGABLE WATERS PROTECTION RULE

#### I. ADMINISTRATIVE INFORMATION

Completion Date of Approved Jurisdictional Determination (AJD): 9/24/2020

ORM Number: MVP-2005-05106-ASG

Associated JDs: N/A

Review Area Location<sup>1</sup>: State/Territory: WI City: City of Cedarburg County/Parish/Borough: Ozaukee

Center Coordinates of Review Area: Latitude 43.317307 Longitude -87.999561

#### **II. FINDINGS**

A. Summary: Check all that apply. At least one box from the following list MUST be selected. Complete the corresponding sections/tables and summarize data sources.
 The review area is comprised entirely of dry land (i.e., there are no waters or water features, including wetlands, of any kind in the entire review area). Rationale: N/A
 There are "navigable waters of the United States" within Rivers and Harbors Act jurisdiction within the review area (complete table in Section II.B).
 There are "waters of the United States" within Clean Water Act jurisdiction within the review area (complete appropriate tables in Section II.C).
 There are waters or water features excluded from Clean Water Act jurisdiction within the review area (complete table in Section II.D).

#### B. Rivers and Harbors Act of 1899 Section 10 (§ 10)<sup>2</sup>

§ 10 Name	§ 10 Size		§ 10 Criteria	Rationale for § 10 Determination
N/A.	N/A.	N/A	N/A.	N/A.

#### C. Clean Water Act Section 404

Territorial Seas and Traditional Navigable Waters ((a)(1) waters): <sup>3</sup>						
(a)(1) Name	(a)(1) Size		(a)(1) Criteria	Rationale for (a)(1) Determination		
N/A.	N/A. N/A.		N/A.	N/A.		

Tributaries ((a)(2) waters):						
(a)(2) Name	(a)(2) Size		(a)(2) Criteria	Rationale for (a)(2) Determination		
N/A.	N/A. N/A.		N/A.	N/A.		

Lakes and ponds, and impoundments of jurisdictional waters ((a)(3) waters):						
(a)(3) Name	(a)(3) Size		(a)(3) Criteria	Rationale for (a)(3) Determination		
N/A.	N/A.	N/A.	N/A.	N/A.		

Adjacent wetlands ((a)(4) waters):						
(a)(4) Name	(a)(4) Size		(a)(4) Criteria	Rationale for (a)(4) Determination		
N/A.	N/A. N/A.		N/A.	N/A.		

<sup>&</sup>lt;sup>1</sup> Map(s)/figure(s) are attached to the AJD provided to the requestor.

<sup>&</sup>lt;sup>2</sup> If the navigable water is not subject to the ebb and flow of the tide or included on the District's list of Rivers and Harbors Act Section 10 navigable waters list, do NOT use this document to make the determination. The District must continue to follow the procedure outlined in 33 CFR part 329.14 to make a Rivers and Harbors Act Section 10 navigability determination.

<sup>&</sup>lt;sup>3</sup> A stand-alone TNW determination is completed independently of a request for an AJD. A stand-alone TNW determination is conducted for a specific segment of river or stream or other type of waterbody, such as a lake, where upstream or downstream limits or lake borders are established. A stand-alone TNW determination should be completed following applicable guidance and should NOT be documented on the AJD Form.



### U.S. ARMY CORPS OF ENGINEERS REGULATORY PROGRAM APPROVED JURISDICTIONAL DETERMINATION FORM (INTERIM) NAVIGABLE WATERS PROTECTION RULE

#### D. Excluded Waters or Features

Excluded waters $((b)(1) - (b)(12))$ : <sup>4</sup>					
Exclusion Name	n Name Exclusion Size		Exclusion <sup>5</sup>	Rationale for Exclusion Determination	
W-09	0.40	acre(s)	(b)(1) Non-adjacent wetland.	Aerial imagery from 2000, 2005, 2010, 2015, and 2018 and Google Earth Street View show that while W-09 extends out of the review area to the north and may be connected to previously delineated wetlands to the west, neither W-9 nor these adjacent wetlands abut at least one point or side of a paragraph (a)(1)-(3) water. The ditch between W-09 and the wetlands to the west does not contain perennial or intermittent flow or lead to an a(1)-(3) water. Based on the United States Geologic Survey and elevation contours, these wetlands would not be flooded by an (a)(1)-(3) water in a typical year. There are no natural or artificial berms, banks, dunes, or similar features physically separating them from a paragraph (a)(1)-(3) water. The only outlet from these wetlands is through overland sheet flow. Therefore, W-09 does not fall under Corps jurisdiction under the NWPR.	

#### **III. SUPPORTING INFORMATION**

- A. Select/enter all resources that were used to aid in this determination and attach data/maps to this document and/or references/citations in the administrative record, as appropriate.
  - ☐ Information submitted by, or on behalf of, the applicant/consultant: Ruekert-Mielke Wetland Delineation Report, November 2019

This information is sufficient for purposes of this AJD.

Rationale: N/A

- ☐ Data sheets prepared by the Corps: Title(s) and/or date(s).
- ☐ Corps site visit(s) conducted on: Date(s).
- Previous Jurisdictional Determinations (AJDs or PJDs): Delineation Concurrance, February 6, 2009 (2008-05106-RMG)
- Antecedent Precipitation Tool: provide detailed discussion in Section III.B.
- □ USDA NRCS Soil Survey: Ozaukee County
- ☐ USFWS NWI maps: Title(s) and/or date(s).
- □ USGS topographic maps: 1 foot contours, City of Cedarburg, Ozaukee County

#### Other data sources used to aid in this determination:

<sup>&</sup>lt;sup>4</sup> Some excluded waters, such as (b)(2) and (b)(4), may not be specifically identified on the AJD form unless a requestor specifically asks a Corps district to do so. Corps districts may, in case-by-case instances, choose to identify some or all of these waters within the review area.

<sup>&</sup>lt;sup>5</sup> Because of the broad nature of the (b)(1) exclusion and in an effort to collect data on specific types of waters that would be covered by the (b)(1) exclusion, four sub-categories of (b)(1) exclusions were administratively created for the purposes of the AJD Form. These four sub-categories are not new exclusions, but are simply administrative distinctions and remain (b)(1) exclusions as defined by the NWPR.



# U.S. ARMY CORPS OF ENGINEERS REGULATORY PROGRAM APPROVED JURISDICTIONAL DETERMINATION FORM (INTERIM) NAVIGABLE WATERS PROTECTION RULE

Data Source (select)	Name and/or date and other relevant information
USGS Sources	N/A.
USDA Sources	N/A.
NOAA Sources	N/A.
USACE Sources	N/A.
State/Local/Tribal Sources	WDNR SWDV, National Hazard Flood Layer
Other Sources	Preliminary Plat of Fairway Village, 2020

B. Typical year assessment(s): N/A

C. Additional comments to support AJD: N/A

NOTIFICATION OF ADMINISTRATIVE APPEAL OPTIONS AND PROCESS AND REQUEST FOR APPEAL					
Applicant: Eric Parker (Heartland Ecological Group, Inc)File No.: 2005-05106-ASGDate: 0	9/24/2020				
Attached is:	See Section below				
INITIAL PROFFERED PERMIT (Standard Permit or Letter of permission)	A				
PROFFERED PERMIT (Standard Permit or Letter of permission)	В				
PERMIT DENIAL	C				
X APPROVED JURISDICTIONAL DETERMINATION	D				
PRELIMINARY JURISDICTIONAL DETERMINATION	Е				

SECTION I - The following identifies your rights and options regarding an administrative appeal of the above decision. Additional information may be found at <a href="http://usace.army.mil/inet/functions/cw/cecwo/reg">http://usace.army.mil/inet/functions/cw/cecwo/reg</a> or Corps regulations at 33 CFR Part 331.

- A: INITIAL PROFFERED PERMIT: You may accept or object to the permit.
- ACCEPT: If you received a Standard Permit, you may sign the permit document and return it to the district engineer for final authorization. If you received a Letter of Permission (LOP), you may accept the LOP and your work is authorized. Your signature on the Standard Permit or acceptance of the LOP means that you accept the permit in its entirety, and waive all rights to appeal the permit, including its terms and conditions, and approved jurisdictional determinations associated with the permit.
- OBJECT: If you object to the permit (Standard or LOP) because of certain terms and conditions therein, you may request that the permit be modified accordingly. You must complete Section II of this form and return the form to the district engineer. Your objections must be received by the district engineer within 60 days of the date of this notice, or you will forfeit your right to appeal the permit in the future. Upon receipt of your letter, the district engineer will evaluate your objections and may: (a) modify the permit to address all of your concerns, (b) modify the permit to address some of your objections, or (c) not modify the permit having determined that the permit should be issued as previously written. After evaluating your objections, the district engineer will send you a proffered permit for your reconsideration, as indicated in Section B below.
- B: PROFFERED PERMIT: You may accept or appeal the permit
- ACCEPT: If you received a Standard Permit, you may sign the permit document and return it to the district engineer for final
  authorization. If you received a Letter of Permission (LOP), you may accept the LOP and your work is authorized. Your
  signature on the Standard Permit or acceptance of the LOP means that you accept the permit in its entirety, and waive all rights
  to appeal the permit, including its terms and conditions, and approved jurisdictional determinations associated with the permit.
- APPEAL: If you choose to decline the proffered permit (Standard or LOP) because of certain terms and conditions therein, you may appeal the declined permit under the Corps of Engineers Administrative Appeal Process by completing Section II of this form and sending the form to the division engineer. This form must be received by the division engineer within 60 days of the date of this notice.
- C: PERMIT DENIAL: You may appeal the denial of a permit under the Corps of Engineers Administrative Appeal Process by completing Section II of this form and sending the form to the division engineer. This form must be received by the division engineer within 60 days of the date of this notice.
- D: APPROVED JURISDICTIONAL DETERMINATION: You may accept or appeal the approved JD or provide new information.
- ACCEPT: You do not need to notify the Corps to accept an approved JD. Failure to notify the Corps within 60 days of the date of this notice, means that you accept the approved JD in its entirety, and waive all rights to appeal the approved JD.
- APPEAL: If you disagree with the approved JD, you may appeal the approved JD under the Corps of Engineers Administrative Appeal Process by completing Section II of this form and sending the form to the division engineer. This form must be received by the division engineer within 60 days of the date of this notice.
- E: PRELIMINARY JURISDICTIONAL DETERMINATION: You do not need to respond to the Corps regarding the preliminary JD. The Preliminary JD is not appealable. If you wish, you may request an approved JD (which may be appealed), by contacting the Corps district for further instruction. Also you may provide new information for further consideration by the Corps to reevaluate the JD.

SECTION II - REQUEST FOR APPEAL or OBJECTIONS TO A	N INITIAL PROFFERED PERMI	T
REASONS FOR APPEAL OR OBJECTIONS: (Describe your re proffered permit in clear concise statements. You may attach additional objections are addressed in the administrative record.)		
ADDITIONAL INFORMATION: The appeal is limited to a revie	w of the administrative record the	Corns mamorandum for the
record of the appeal conference or meeting, and any supplemental clarify the administrative record. Neither the appellant nor the Co	information that the review officer rps may add new information or ar	has determined is needed to nalyses to the record. However,
you may provide additional information to clarify the location of i POINT OF CONTACT FOR QUESTIONS OR INFORMATION		ministrative record.
If you have questions regarding this decision and/or the appeal process you may contact:	If you only have questions regard also contact the Division Engine	
Anthony J. Kitchen	Administrative Appeals Revie	ew Officer
U.S. Army Corps of Engineers Brookfield Field Office	Mississippi Valley Division P.O. Box 80 (1400 Walnut St	reet)
250 N. Sunny Slope Road, Ste. 296	Vicksburg, MS 39181-0080	
Brookfield, WI 53005 (651) 290-5729	601-634-5820 FAX: 601-6	534-5816
RIGHT OF ENTRY: Your signature below grants the right of ent consultants, to conduct investigations of the project site during the		
notice of any site investigation, and will have the opportunity to p	articipate in all site investigations.	
	Date:	Telephone number:
Signature of appellant or agent.		